

Medical Entomology Quarterly Report Kimberley Health Region: Oct – Dec 2021



Ross River virus disease case data summary

Western Australia: 2021/22

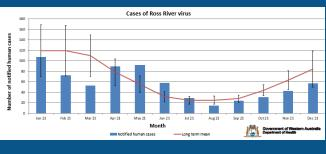
Data reflected in this summary of mosquito-borne disease is taken from the Western Australia Notifiable Infectious Disease Database (WANIDD) and includes enhanced surveillance data collected by Population Health Units and local governments (only locations with notified cases of disease are shown in tables and figures).

Ross River virus (RRV)

Western Australia

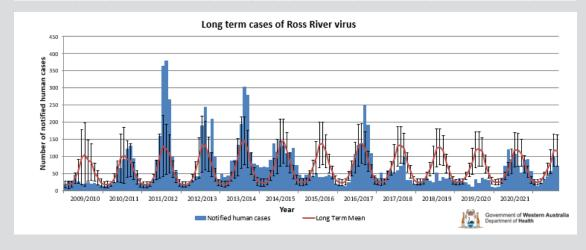
A total of **129** cases of RRV were notified between 1 October 2021 and 31 December 2021 in Western Australia. Of these **97** cases were notified by Doctor and follow-up data is available for **63** cases.

The number of cases was **significantly below the long term mean** for October and November, and below the long term mean for December 2021.





Serologically confirmed doctor-notified and laboratory reported cases of Ross River virus																
	disea	ise ea	ich m	onth	in W	A, Ju	ly 20	21	June	2022	#					
								_								
	*Compi	lea by i	the Me	dicai	Enton	nology	, WA	Depar	tment	от не	aith					
REGION		Jul	Aug	Sep	Oct	Nov	Dec	Jan	Feb	Mar	Арг	May	Jun	Total	Crude Rate	Age Std Rate
KIMBERLEY		0	3	0	1	1	0	1	1	0	0	0	0	7	19.4	19.7
PILBARA		1	0	0	1	2	0	1	1	0	0	0	0	6	9.5	8.3
GASCOYNE		11	2	1	0	0	0	0	0	0	0	0	0	14	151.2	151.3
MIDWEST		1	1	8	3	4	3	3	0	0	0	0	0	23	38.4	34.8
WHEATBELT		1	0	2	3	5	1	4	4	0	0	0	0	20	29.3	30.7
METRO		3	3	2	7	11	18	39	41	0	0	0	0	124	6.7	6.7
SW - PEEL		1	3	3	11	10	15	20	11	0	0	0	0	74	26.1	26.8
SW - LESCHENAULT		5	0	1	0	2	5	10	6	0	0	0	0	29	38.9	39.8
SW - Geographe		0	0	1	0	2	3	5	0	0	0	0	0	11	18.7	19.3
SW - ELSEWHERE		3	0	1	0	1	3	4	3	0	0	0	0	15	30.9	26.0
SOUTH WEST(Total)		9	3	6	11	15	26	39	20	0	0	0	0	129	27.8	
GREAT SOUTHERN		2	1	2	3	2	7	13	5	0	0	0	0	35	57.0	55.3
GOLDFIELDS-ESPERANCE		0	2	3	1	2	2	2	0	0	0	0	0	12	22.3	20.9
WA UNDETERMINE	ED	0	0	0	0	0	0	0	0	0	0	0	0	0		
INTERSTATE		2	0	1	1	2	0	0	0	0	0	0	0	6		
WA TOTAL (does not include interstate)		28	15	24	30	42	57	102	72	0	0	0	0	370		



Ross River virus disease case data summary

Kimberley Health Region: Oct - Dec 2021



Data reflected in this summary of mosquito-borne disease is taken from the Western Australia Notifiable Infectious Disease Database (WANIDD) and includes enhanced surveillance data collected by Population Health Units and local governments (only locations with notified cases of disease are shown in tables and figures).

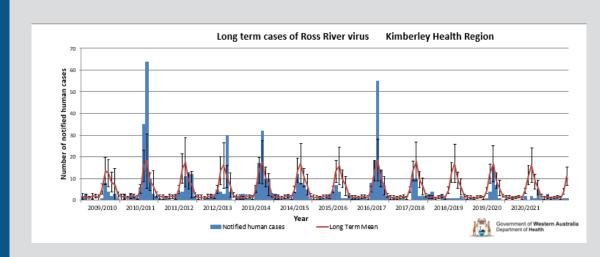
Ross River virus (RRV)

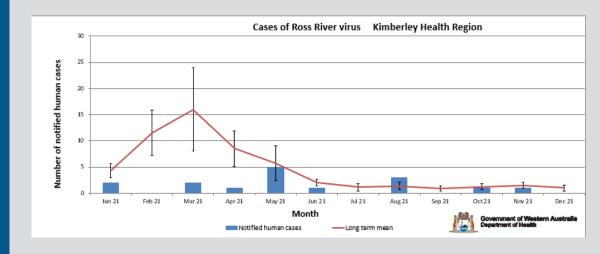
Kimberley Health Region

2 RRV cases were notified for the Kimberley Health Region including one case notified by Doctor. Follow-up data is not available.

The number of cases was at the long term mean for October and below the long term mean for November and December.

RRV 2021	Oct	Nov	Dec	Total
Kimberley	1	1		2
Broome (S)	1			1
BROOME	1			1
Wyndham-East Kimberley (S)		1		1
KUNUNURRA		1		1
Total	1	1		2





Barmah Forest virus disease case data summary

Kimberley Health Region and State summary: Oct - Dec 2021

Data reflected in this summary of mosquito-borne disease is taken from the Western Australia Notifiable Infectious Disease Database (WANIDD) and includes enhanced surveillance data collected by Population Health Units and local governments (only locations with notified cases of disease are shown in tables and figures).

Barmah Forest virus (BFV) Western Australia

A total of 10 cases of BFV have been reported between 1 October 2021 and 31 December 2021 in Western Australia. 4 were notified by Doctor and follow-up data is available for 3 cases.

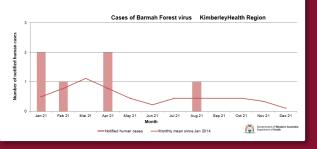
The number of cases was above the long term mean for November and December.



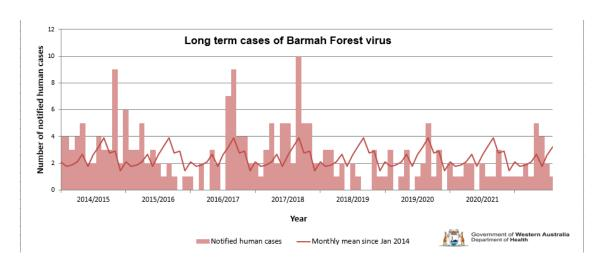
Barmah Forest virus (BFV) Kimberley Health Region

No BFV cases were notified in the Kimberley Health Region between October to December 2021.

The long term monthly mean is at most one case per month for this region.



Serologically confirmed doctor-notified and laboratory reported cases of Barmah Forest virus disease each month in WA, July 2021 - June 2022 #																	
		dise	ase ea	ich m	onth	in W	A, Ju	ly 20	21	June	2022	#					
		* Comp	ilad by	the Me	dical	Enton	ologu	IA/A	Donar	tmon	of Ho	olth					
		Сотр	neu by i	ile ivie	uicai	EIILOII	lology	, WA	рераг	unem	oi ne	aiui					
REGION			Jul	Aug	Sep	Oct	Nov	Dec	Jan	Feb	Mar	Apr	May	Jun	Total	Crude Rate	Age Std Rate
KIMBERLEY			0	1	0	0	0	0	0	1	0	0	0	0	2	5.5	12.2
PILBARA			0	0	0	0	0	0	0	0	0	0	0	0	0	0.0	0.0
GASCOYNE			0	0	0	0	0	0	1	0	0	0	0	0	1	10.8	15.7
MIDWEST			0	0	0	0	3	0	0	0	0	0	0	0	3	5.0	5.5
WHEATBELT			1	0	0	0	0	0	0	0	0	0	0	0	1	1.5	2.1
METRO			0	0	1	0	0	0	0	0	0	0	0	0	1	0.1	0.1
SW - PEEL			0	0	1	0	0	1	0	0	0	0	0	0	2	0.7	0.5
SW - LESCHENAU	LT		0	0	0	0	0	0	0	0	0	0	0	0	0	0.0	0.0
SW - Geographe			0	0	0	0	1	2	1	0	0	0	0	0	4	6.8	5.7
SW - ELSEWHERE			0	0	0	0	0	0	0	0	0	0	0	0	0	0.0	0.0
SOUTH WEST(0	0	1	0	1	3	1	0	0	0	0	0	6	1.3	
GREAT SOUTHERN		0	0	0	0	1	1	0	0	0	0	0	0	2	3.3	2.3	
GOLDFIELDS-ESPERANCE		0	0	0	1	0	0	0	0	0	0	0	0	1	1.9	2.2	
WA UNDETERM	MINED		0	0	0	0	0	0	0	0	0	0	0	0	0		
INTERSTATE			0	0	0	0	0	0	1	0	0	0	0	0	1		
WA TOTAL (does not include interstate)			1	1	2	1	5	4	2	1	0	0	0	0	17		



Climate outlook for Western Australia

Mar - May 2022

Predicted impact of climatic conditions on mosquito breeding

La Niña remains active and is at or past its peak and should return to neutral in coming months during autumn.

The IOD is neutral levels, and has little influence on Australian climate at this time of year.

Impact on mosquito breeding: Warmer days and nights across much of the state are conducive to mosquito breeding and possible mosquito-borne virus activity where water remains stagnant.

No MVE or Kunjin virus activity has been detected in sentinel chicken flocks in the Pilbara and Kimberley since September 2021.

El Niño-Southern Oscillation (ENSO)

A weather forecast based on interaction between the atmosphere and tropical Pacific Ocean. Conditions can be El Niño, La Niña or neutral:

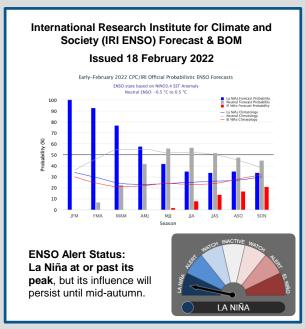
El Niño: Associated with drier conditions, decreased rainfall and tidal activity. Warmer days in south. Late start to northern wet season with less cyclones and less flooding.

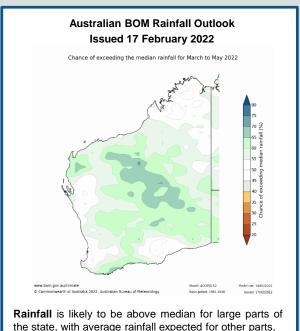
La Niña: Associated with wetter, cooler days and warmer nights (due to increased cloud cover). Earlier start to the northern wet season with more tropical cyclones. More conducive to mosquito breeding and possible mosquito-borne virus activity.

Indian Ocean Dipole (IOD)

Positive IOD: Brings below average winter-spring rainfall, warmer days in the west, warmer nights in the south west, and cooler nights in the north.

Negative IOD: Brings above average winter-spring rainfall, cooler days in the south, and warmer nights in the north with increased chances of flooding.





Chance of exceeding the median maximum temperature for March to May 2022 Davtime temperatures are likely to be above median the coastal areas and tropical north, with average temperatures in other areas. Chance of exceeding the median minimum temperature for March to May 2022

Australian BOM Temperature Outlook

Issued 17 February 2022

Night-time temperatures are very likely to be warmer than median across the whole state.

Commonwealth of Australia 2022, Australian B