

Medical Entomology Quarterly Report North Metropolitan Health Region: Apr – Jun 2021



Ross River virus disease case data summary

Western Australia: 2020/21

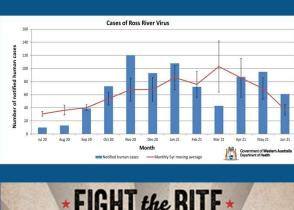
Data reflected in this summary of mosquito-borne disease is taken from the Western Australia Notifiable Infectious Disease Database (WANIDD) and includes enhanced surveillance data collected by Population Health Units and local governments (only locations with notified cases of disease are shown in tables and figures).

Ross River virus (RRV)

Western Australia

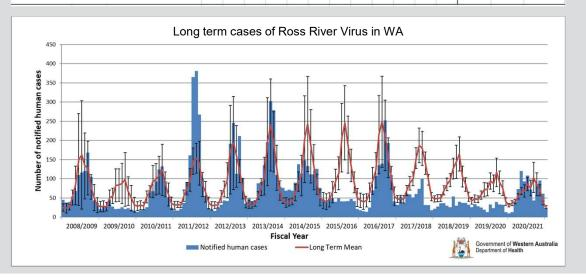
A total of 243 cases of RRV have been reported between 1 April 2021 and 30 June 2021 in Western Australia. Of these 195 cases were notified by Doctor and follow-up data is available for 83 cases.

The number of cases was **significantly above** the 5-year moving average for May and June and average for April.





Serologically confirmed doctor-notified and laboratory reported cases of Ross River virus																
	dis	ease ea	ch m	onth	in W	A, Ju	ıly 20	20	June	2021	#					
	#Com	piled by	the M	odical	Entor	nologi	, 14/4	Donas	tmont	of Hor	lth					
	Com	piled by	uie wi	euicai	LINUI	lology	, WA	Depar	unem	OI Hea	iiui					
REGION		Jul	Aug	Sep	Oct	Nov	Dec	Jan	Feb	Mar	Apr	May	Jun	Total	Crude Rate	Age Std Rate
KIMBERLEY		0	0	2	0	0	0	2	0	2	1	5	1	13	36.2	34.8
PILBARA		0	0	0	0	0	1	1	1	1	1	2	2	9	14.5	14.1
GASCOYNE		0	0	2	1	1	0	0	0	0	5	7	13	29	312.6	304.5
MIDWEST		0	6	11	13	5	2	2	1	0	10	8	3	61	101.7	100.1
WHEATBELT		0	0	2	1	3	3	1	2	1	4	18	5	40	58.7	59.5
METRO		4	1	5	6	6	15	18	33	16	30	32	22	188	10.4	10.1
	PEEL	3	3	8	12	20	11	12	10	4	6	10	5	104	37.5	37.2
	LESCHENAULT	1	0	4	6	18	8	10	4	3	9	5	1	69	93.2	92.0
	GEOGRAPHE	1	2	5	29	54	34	10	2	4	4	2	2	149	257.9	247.6
	ELSEWHERE SW	0	0	0	2	4	6	12	3	3	9	4	2	45	93.9	92.9
SOUTH WEST		5	5	17	49	96	59	44	19	14	28	21	10	367	80.3	
GREAT SOUTHERN	1	1	1	0	2	5	6	26	12	7	6	3	2	71	116.4	116.4
GOLDFIELDS-ESPERANCE		0	0	0	1	4	7	14	3	3	2	0	2	36	66.2	63.0
WA UNDETERMINED		0	0	0	0	0	0	0	0	0	0	0	0	0		
INTERSTATE		0	0	0	0	1	0	1	2	0	1	1	2	8		
WA TOTAL (does not include interstate)		10	13	39	73	120	93	108	71	44	87	96	60	814		



Ross River virus disease case data summary

North Metropolitan Health Region: Apr – Jun 2021

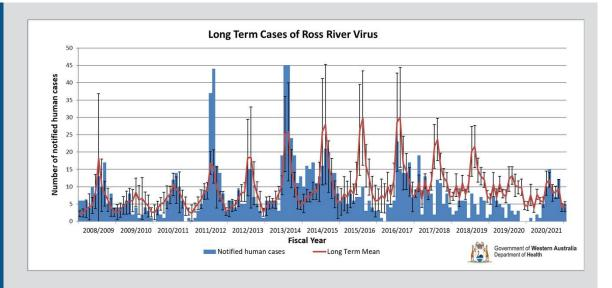
Data reflected in this summary of mosquito-borne disease is taken from the Western Australia Notifiable Infectious Disease Database (WANIDD) and includes enhanced surveillance data collected by Population Health Units and local governments (only locations with notified cases of disease are shown in tables and figures).

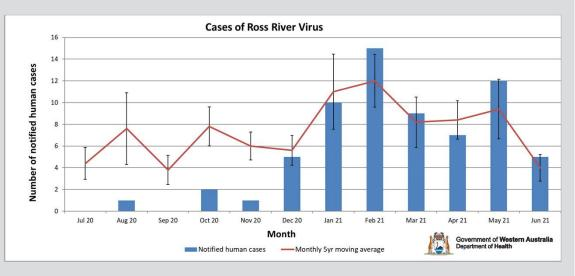
Ross River virus (RRV)

North Metropolitan Health Region

24 RRV cases for the North Metropolitan Health Region with 23 cases notified by Doctor. Follow-up data is available for 8 cases. The number of cases was **below** the 5-year moving average for April and **above** for May and June.

RRV 2021	Apr	May	Jun	Total
Metro	7	12	5	24
Cambridge (T)			1	1
CITY BEACH			1	1
Claremont (T)	1	1		2
CLAREMONT	1			1
SWANBOURNE		1		1
Cottesloe (T)		1		1
COTTESLOE		1		1
Joondalup (C)	3	4	2	9
JOONDALUP		1	1	2
KINGSLEY	2	2	1	5
WOODVALE	1	1		2
Mosman Park (T)	1			1
MOSMAN PARK	1			1
Nedlands (C)	1			1
DALKEITH	1			1
Stirling (C)		2	1	3
BALGA		1		1
GWELUP		1		1
NOLLAMARA			1	1
Swan (C)		1		1
BALLAJURA		1		1
Wanneroo (C)	1	3	1	5
MERRIWA		1		1
MINDARIE			1	1
RIDGEWOOD	1			1
TAPPING		1		1
WANNEROO		1		1
Total	7	12	5	24





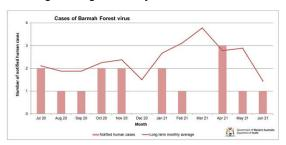
Barmah Forest virus disease case data summary North Metropolitan Health Region and State summary: Apr - Jun 2021

Data reflected in this summary of mosquito-borne disease is taken from the Western Australia Notifiable Infectious Disease Database (WANIDD) and includes enhanced surveillance data collected by Population Health Units and local governments (only locations with notified cases of disease are shown in tables and figures).

Barmah Forest virus (BFV) Western Australia

A total of 5 cases of BFV have been reported between 1 April 2021 and 30 June 2021 in Western Australia. 4 were notified by Doctor and follow-up data is available for 2 of these cases.

The number of cases was below the 5-year moving average for May and June.

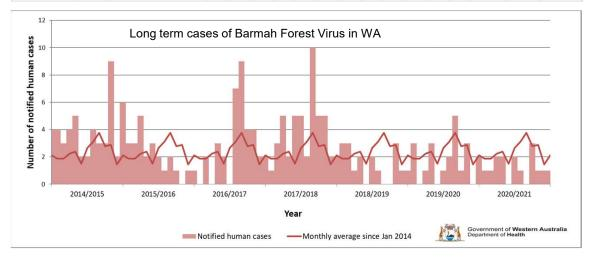


Barmah Forest virus (BFV) North Metropolitan Health Region

No BFV cases in the North Metropolitan Health Region between April - June 2021.

The 5-year moving average is less than one case per month for this region.

	Serologically confirmed						_					rmah	Fore	st virus	\$	
	dis	ease ea	ich m	onth	in W	A, Ju	ly 20	20	June	2021	#					
	#Com	piled by	the Me	odical	Enton	nologi	, 14/4	Dona	tmont	of Ho	lth					
	Con	ipiled by	uie wie	cuicai	LINOI	lology	, WA	Depai	unem	OI HE	nur					
REGION		Jul	Aug	Sep	Oct	Nov	Dec	Jan	Feb	Mar	Apr	May	Jun	Total	Crude Rate	Age Std Rate
KIMBERLEY		2	0	1	1	0	0	2	1	0	2	0	0	9	25.1	23.1
PILBARA		0	0	0	0	0	0	0	0	0	0	0	0	0	0.0	0.0
GASCOYNE		0	0	0	0	1	0	0	0	0	0	1	0	2	21.6	24.2
MIDWEST		0	0	0	0	0	0	0	0	0	0	0	0	0	0.0	0.0
WHEATBELT		0	0	0	0	0	0	0	0	0	0	0	0	0	0.0	0.0
METRO		0	0	0	0	0	0	0	0	0	0	0	0	0	0.0	0.0
	PEEL	0	0	0	0	0	0	0	0	0	0	0	1	1	0.4	0.3
	LESCHENAULT	0	0	0	0	1	0	0	0	0	0	0	0	1	1.4	1.7
	GEOGRAPHE	0	0	0	1	0	0	0	0	0	1	0	0	2	3.5	3.4
	ELSEWHERE SW	0	0	0	0	0	0	0	0	0	0	0	0	0	0.0	0.0
SOUTH WEST		0	0	0	1	1	0	0	0	0	1	0	1	4	0.9	
GREAT SOUTHERN		0	0	0	0	0	0	0	0	0	0	0	0	0	0.0	0.0
GOLDFIELDS-ESPERANCE		0	1	0	0	0	0	0	0	0	0	0	0	1	1.8	1.6
WA UNDETERMINED		0	0	0	0	0	0	0	0	0	0	0	0	0		
INTERSTATE		0	0	0	0	0	0	0	0	0	0	0	0	0		
WA TOTAL (does not include interstate)		2	1	1	2	2	0	2	1	0	3	1	1	16		



Climate outlook for Western Australia

Sep-Nov 2021

Predicted impact of climatic conditions on mosquito breeding

The El Niño-Southern Oscillation (ENSO) remains neutral. Climate model outlooks indicate this neutral phase will last at least until October.

The IOD is currently negative and predicted to last throughout spring. Despite this BOM are predicting lower than average rainfall across much of the state for the next few months.

Impact on mosquito breeding: In the north of state, warmer days and nights are conducive to mosquito breeding and possible mosquito-borne virus activity. Both MVE and Kunjin virus activity has been detected in some Kimberley and Pilbara sentinel chicken flocks from April through to August 2021.

El Niño-Southern Oscillation (ENSO)

A weather forecast based on interaction between the atmosphere and tropical Pacific Ocean. Conditions can be El Niño, La Niña or

El Niño: Associated with drier conditions, decreased rainfall and tidal activity. Warmer days in south. Late start to northern wet season with less cyclones and less flooding.

La Niña: Associated with wetter, cooler days and warmer nights (due to increased cloud cover). Earlier start to the northern wet season with more tropical cyclones. More conducive to mosquito breeding and possible mosquito-borne virus activity.

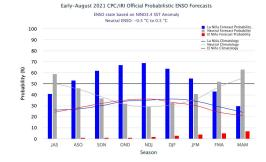
Indian Ocean Dipole (IOD)

Positive IOD: Brings below average winter-spring rainfall, warmer days in the west, warmer nights in the south west, and cooler nights in the north.

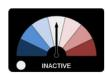
Negative IOD: Brings above average winter-spring rainfall, cooler days in the south, and warmer nights in the north with increased chances of flooding.

International Research Institute for Climate and Society (IRI ENSO) Forecast

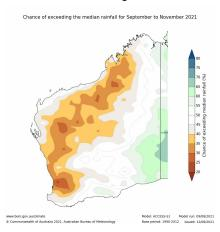
Issued 12 August 2021



ENSO Alert Status: El Niño-Southern Oscillation likely to remain neutral to October



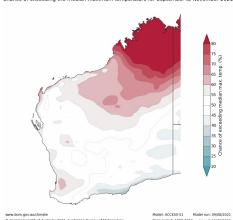
Australian BOM Rainfall Outlook Issued 12 August 2021



Despite the negative IOD, Rainfall is likely to be at or below average for most of the state.

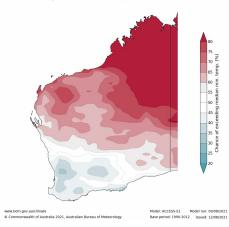
Australian BOM Temperature Outlook Issued 12 August 2021

Chance of exceeding the median maximum temperature for September to November 2021



Daytime temperatures are likely to be average for the state with the exception of the far north which is predicted to be above average.

Chance of exceeding the median minimum temperature for September to November 2021



Night-time temperatures are very likely to be warmer than average across the north and cooler than average in the south.